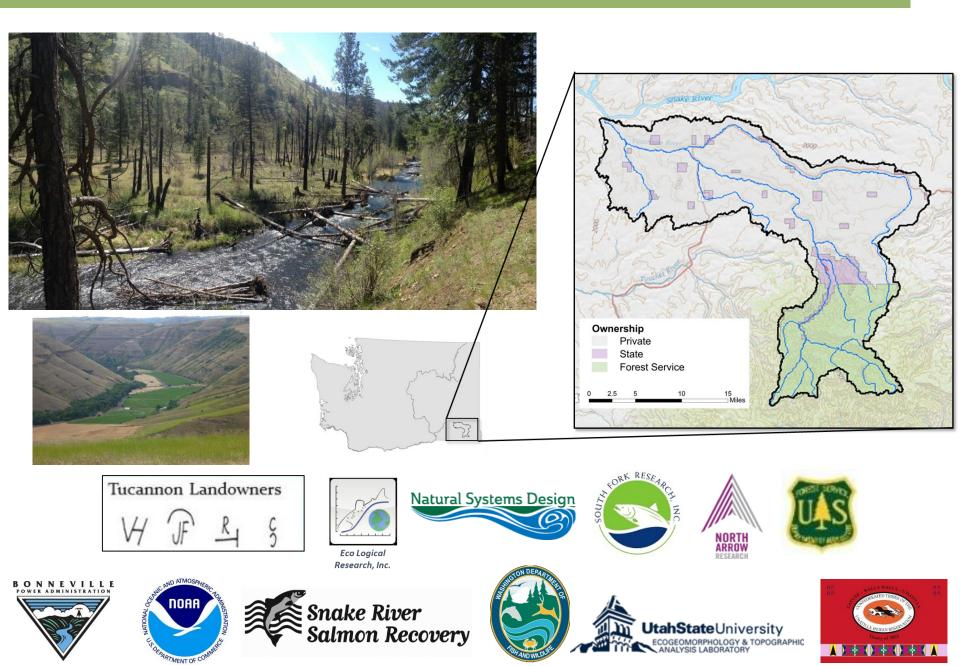
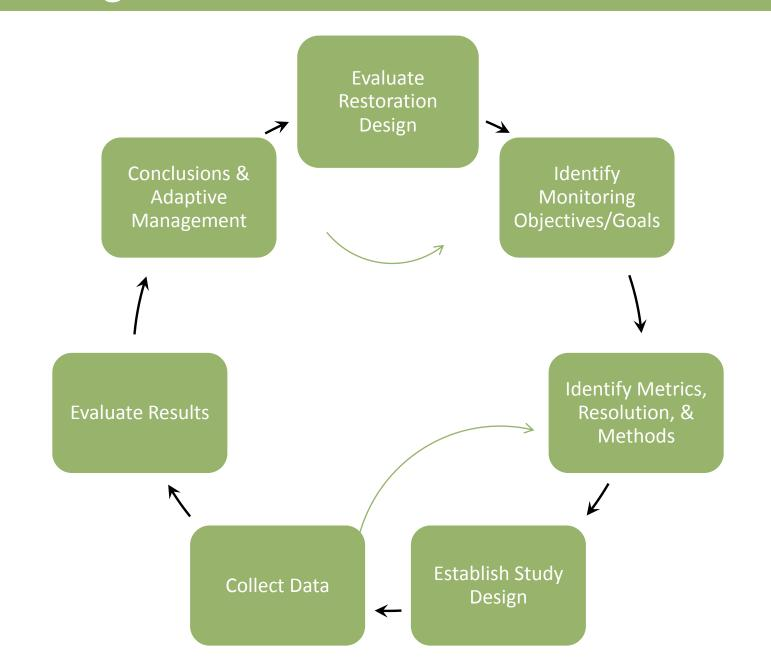
Tucannon River Monitoring



Monitoring Framework



Evaluate Restoration Design

- Target Species: Spring Chinook Other Species: Steelhead, Bull Trout Life Stage: Egg to Smolt* Temporal Use:
 - Juvenile Rearing
 - Overwinter
 - High/Low Flows
- Limiting Factors
 - Channel Complexity
 - Floodplain Confinement
- Primary Restoration Actions to Address Factors:
 - Levee Removal
 - LWD
 - Create/Enhance Side Channels

*Can't ignore other life stages

Evaluate Restoration Design

Envisioned Condition

- Dynamic, Multi-threaded Channel
- Floodplain Inundation at High Flows
- Complexity from Bar and Pool Formation
- Natural LWD Recruitment

Expected Outcomes (general*)

- Levee removal
 - Floodplain access
 - Near channel riparian regeneration
- LWD
 - Sediment entrainment & bar formation
 - Scour pools
 - Hyporheic exchange
 - Side channel creation
 - Flow attenuation
 - Push water onto floodplain

*More explicit outcomes for individual projects






Identify Monitoring Objectives & Goals

Objectives - Habitat

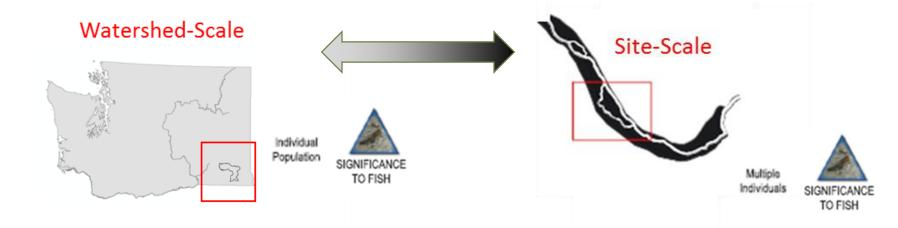
- Implementation Monitoring
 - Account for Design Implementation
 - Increase spatial resolution of Effectiveness Monitoring
- Watershed Status, Trends & Effectiveness Monitoring
 - Inform Progress Towards Recovery Plan Goals
 - Channel Complexity
 - 1 key LWD piece per channel width
 - Increase pool frequency by 15%
 - Floodplain Confinement
 - Reduce unnatural confinement to <30% river length</p>
 - Inform Progress Towards Goals Outlined in BiOp
 - 17% improvement in overall habitat conditions



Identify Monitoring Objectives & Goals

Scale of Inference

- Status and Trend Monitoring
 - Tucannon River Watershed
 - Chinook Domain (Mainstem Tucannon River)
 - Focus on Upper Assessment Area (Major Spawning Area)
- Implementation Monitoring
- Project Effectiveness Monitoring
 - Individual Restoration Projects Site Scale



What should we measure?

- Limiting Factors
 - Channel Complexity
 - Floodplain Connectivity
- Restoration Plan Goals
 - 1 key LWD piece per channel width
 - Increase pool frequency by 15%
- BiOp Goal
 - 17% improvement in overall habitat conditions

What should we measure?

- Limiting Factors
 - Channel Complexity
 - Floodplain Connectivity
- Restoration Plan Goals
 - 1 key LWD piece per channel width
 - Increase pool frequency by 15%
- BiOp Goal
 - 17% improvement in overall habitat conditions

Implementation Monitoring

LWD, Pools, Side Channels

<u>Status, Trend, & Effectiveness</u> <u>Monitoring</u>

- LWD, Channel Units, Side Channels
 - Frequencies, Lengths (SC)
- Geomorphic Change
 - Erosion, Deposition
- Habitat Suitability
 - Weighted Usable Area
 - Carrying Capacity
- Confinement
 - %Fragmentation, Length

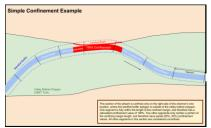
How should we measure it?	Implementation Monitoring
 Rapid Habitat Surveys 	 LWD, Pools, Side Channels
	<u>Status, Trend, & Effectiveness</u> <u>Monitoring</u>
 Habitat Surveys w/ Topographic Surveys 	 LWD, Channel Units, Side Channels Frequencies, Lengths (SC)
 Topographic Surveys 	 Geomorphic Change Erosion, Deposition
 Habitat Surveys w/ Topographic Surveys 	 Habitat Suitability Weighted Usable Area Carrying Capacity
 Remote Sensing/GIS 	 Confinement %Fragmentation, Length

How should we measure it?

Habitat & Topographic Surveys
 Columbia Habitat Monitoring Program
 (CHaMP) Protocol

Scientific Protocol for Salmonid Habitat Surveys within the Columbia Habitat Monitoring Program	
2015 Field Version	L
Jame 61, 2015	l
Propued and fanded by the Bouneville Power Administration 's Columbia Habitat Monitoring Program	l
	L
For	L
Baunevälk Power Administration's Columbia Habitat Manitoring Program	

- Remote Sensing/GIS
 Integrated Status and Effectiveness
 Monitoring Program (ISEMP)
 - Confinement Tool



Implementation Monitoring

LWD, Pools, Side Channels

<u>Status, Trend, & Effectiveness</u> <u>Monitoring</u>

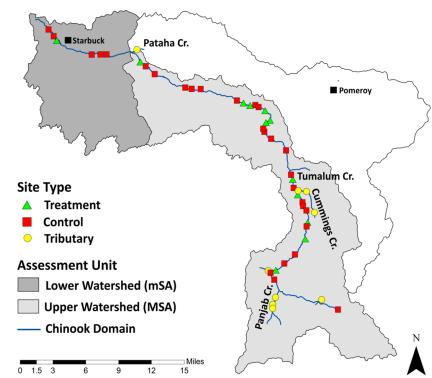
- LWD, Channel Units, Side Channels
 - Frequencies, Lengths (SC)
- Geomorphic Change
 - Erosion, Deposition
- Habitat Suitability
 - Weighted Usable Area
- Confinement
 - %Fragmentation, Length

Set Expectations

- LWD
 - Substantial increase in LWD directly after restoration
 - Gradual increase at non-treated (control) sites due to natural recruitment
- Channel Units
 - No immediate increase in pools at treatment sites or control
 - Increase in pool frequencies at treatment sites incrementally given high flow events
- Geomorphic Change
 - Short term dominance of deposition at treated sites then balance between erosion and deposition
 - More overall geomorphic change at treated sites than control sites
- Habitat Suitability
 - Increase in suitability at treated sites given geomorphic change
- Confinement
 - Decreased fragmentation and confinement in restoration areas

Establish Study Design

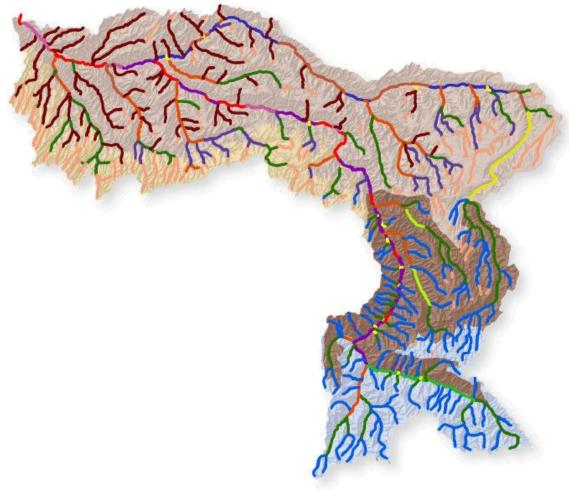
- **GRTS Generalized Random Tesselation Stratified**
- Spatial Design
 - Control/Treatment Strata on Mainstem
 - 41 Sites (14 Treatment, 27 Control)
 - Paired Treatment/Controls
 - Tributaries
 - 9 Sites
- Temporal design
 - Rotating Panel (Annual, 3-year rotation)
 - Pre-Treatment, Post Treatment
- Response design
 - Habitat Surveys, Topographic Surveys (CHaMP)
- Inference Design
 - GRTS watershed roll up
 - Status, Trend, Treatment Effect
 - Compare Treatment/Controls
 - Effectiveness Monitoring
 - Pre/Post Restoration (BACI)



Establish Study Design

Reach Types – Geomorphic Context

- Compare Treatment/Controls
 - Effectiveness Monitoring
 - Pre/Post Restoration (BACI)



River Styles



10

0


N

20 KM

Collect Data

Implementation Logistics

- Communicate With Stakeholders
 - Landowners
 - Site Access
 - Restoration Implementers
 - Timing of Restoration
- Coordinate Data Collection
 - WDFW
 - Eco Logical Research, Inc.
 - Natural Systems Design
 - Umatilla Tribe
 - Snake River Salmon Recovery Board
 - WSU/USU Graduate Students
 - Cramer Fish Sciences



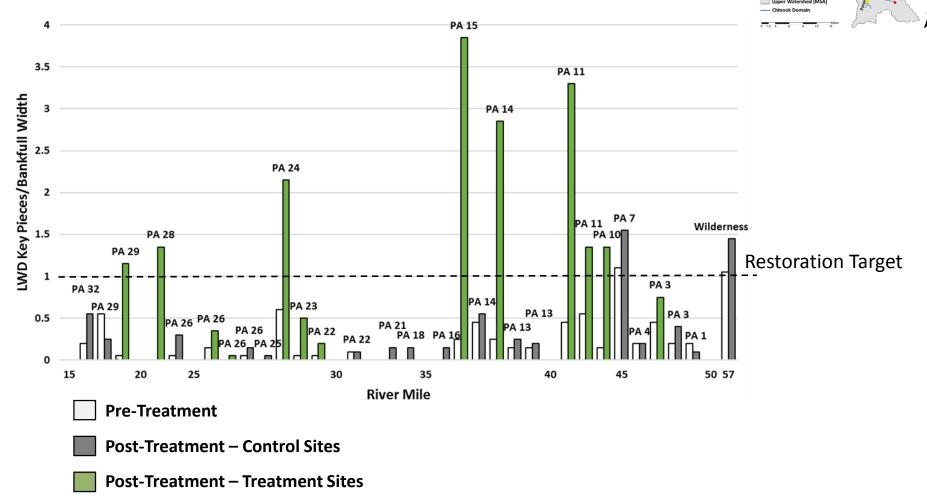






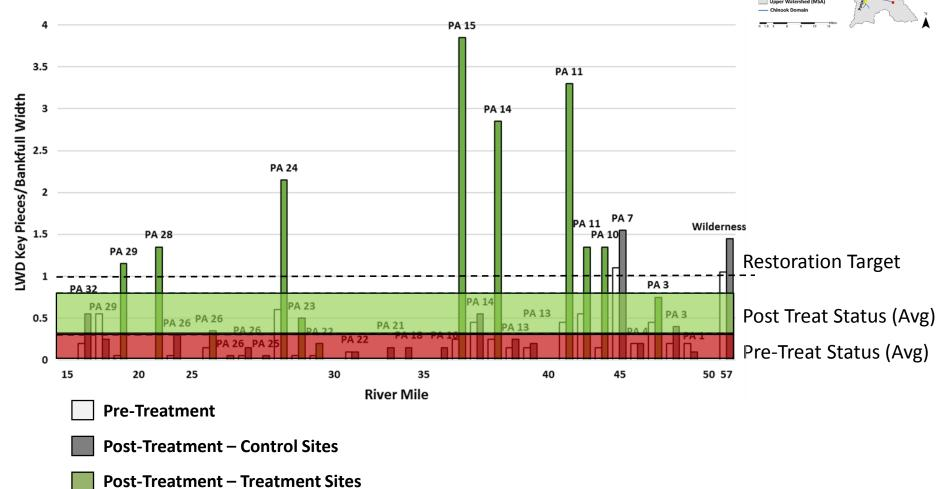
- CHaMP Habitat Surveys
 - LWD
 - Pools
- Topographic Surveys (CHaMP)
 - Tools
 - Geomorphic Change Detection
 - Habitat Suitability Models

- CHaMP Habitat Surveys
 - LWD
 - Restoration Plan Goals
 - 1 key LWD piece per channel width



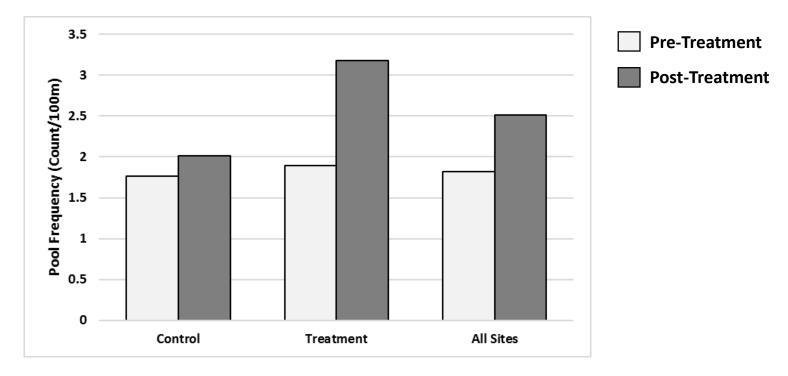
Site Type
Treatm
Control

- CHaMP Habitat Surveys
 - LWD
 - Restoration Plan Goals
 - 1 key LWD piece per channel width



Site Type
Treatm

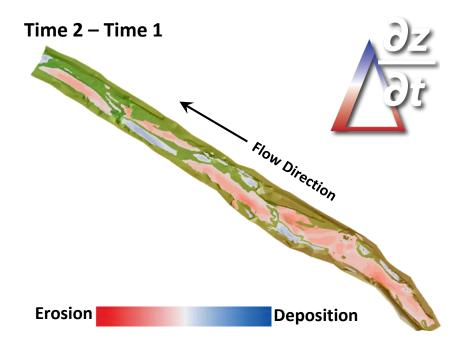
- CHaMP Habitat Surveys
 - Pools
 - Restoration Plan Goals
 - Increase pool frequency by 15%

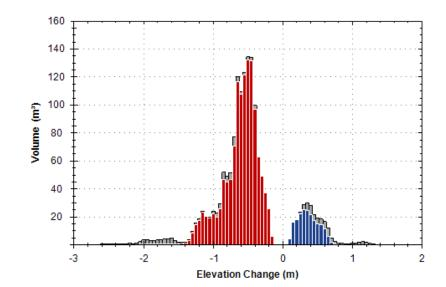


38.5% increase in pool frequency in Upper Watershed

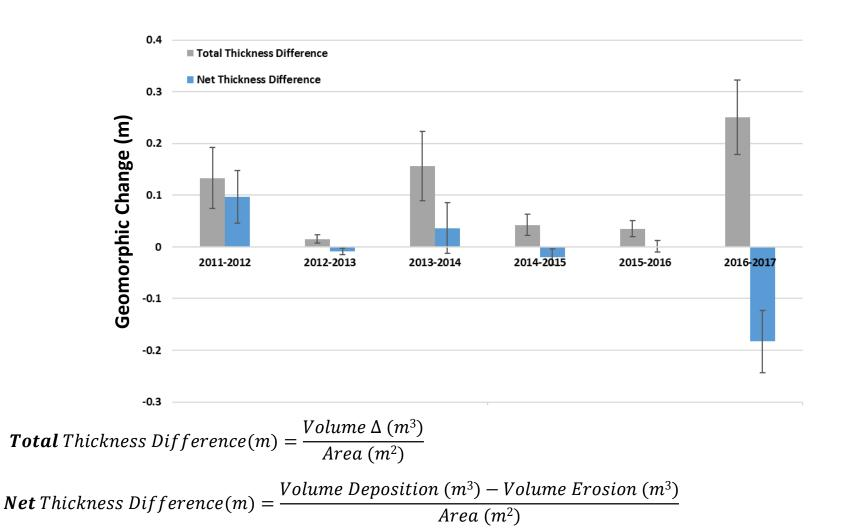
Questions To Ask:

- How much erosion/deposition?
 - Sediment Budget
- How is the river behaving?
 - Channel Dynamics
 - Restoration Design
- Were we able to change behavior?
 - Restoration Effectiveness
- Where did geomorphic changes occur?
 - Structure Effectiveness

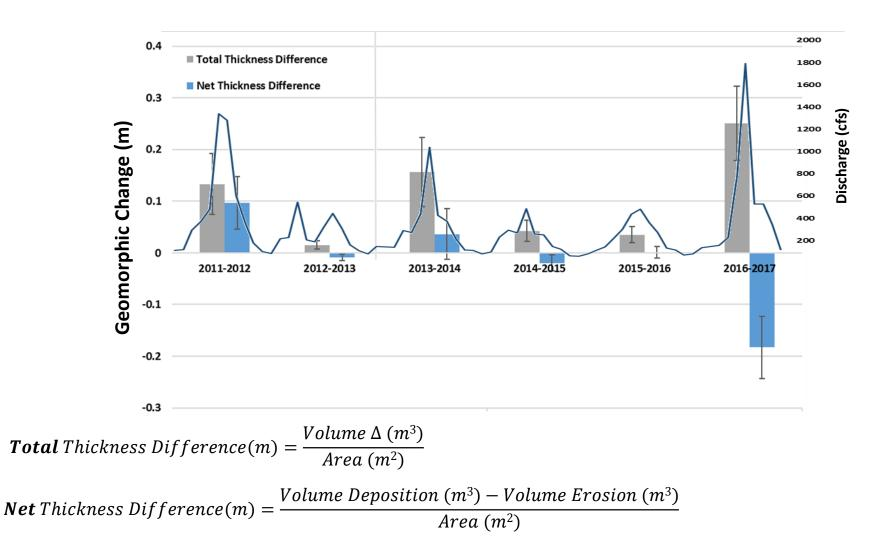




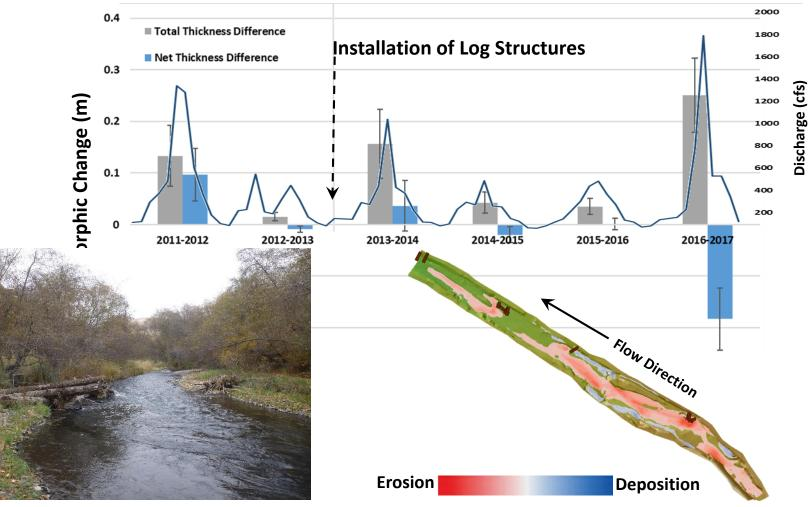
- How is the river behaving?
 - Channel Dynamics
 - What restoration design(s) would best capitalize on these dynamics?



- How is the river behaving?
 - Channel Dynamics
 - What restoration design(s) would best capitalize on these dynamics?

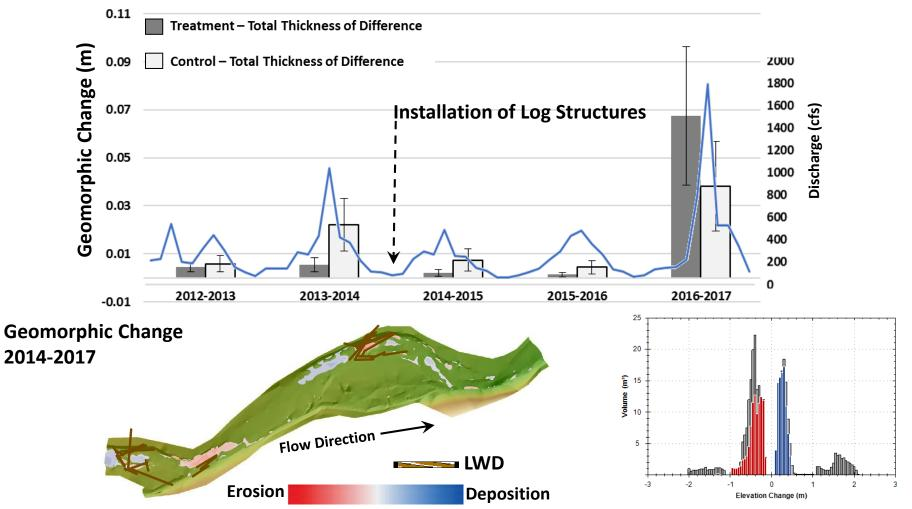


- Where we able to change the behavior?
 - Restoration Effectiveness
- Where did change occur?
 - Structure Effectiveness

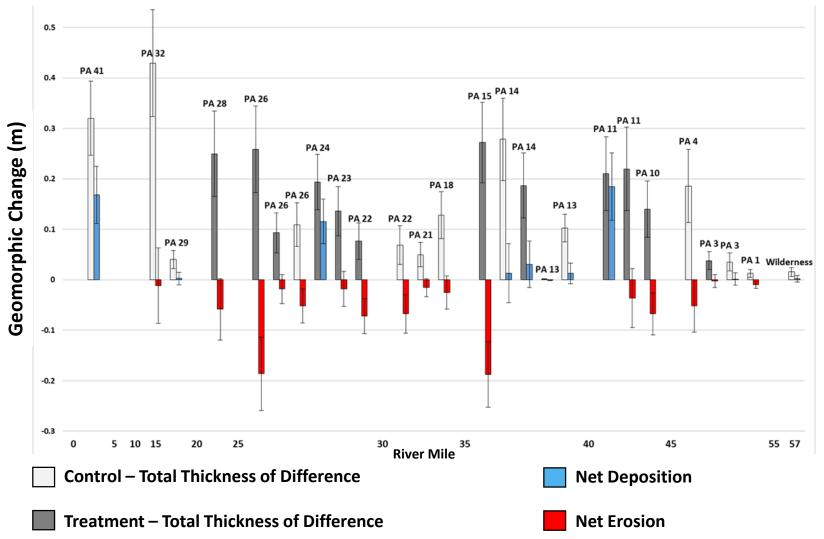


- Where we able to change the behavior?
 - Restoration Effectiveness
- Where did change occur?
 - Structure Effectiveness

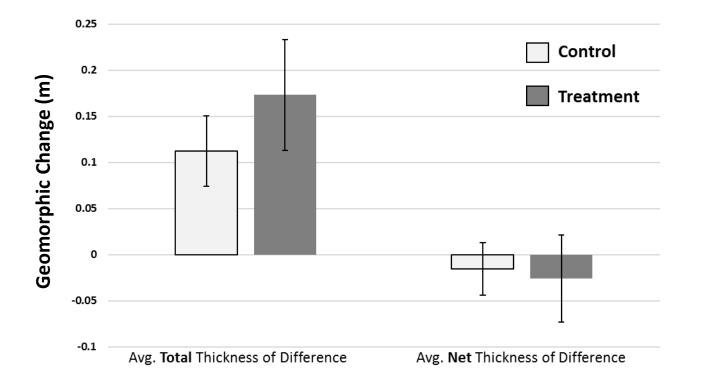
Total Thickness Difference $(m) = \frac{Volume \Delta (m^3)}{Area (m^2)}$



- Where we able to change the behavior?
 - Restoration Effectiveness
- Where did change occur?



- Where we able to change the behavior?
 - Restoration Effectiveness
- Where did change occur?

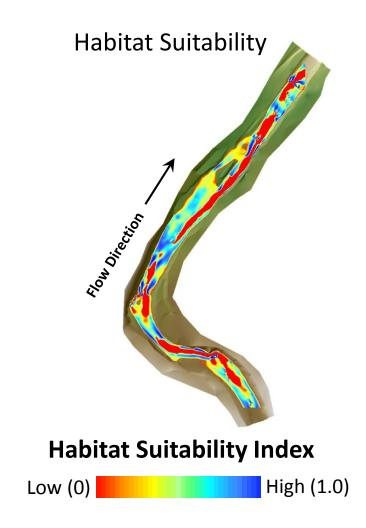


Habitat Suitability Models

- How do changes in conditions influence habitat suitability?
 - Restoration Effectiveness
- Site Summary Metrics:
- Weighted Usable Area (WUA)

$$WUA = \sum_{i=1}^{n} Suitability_i * Area_i$$

- Normalized WUA
 - WUA/Area
 - Standardized, easier to compare among sites/basins
- Carrying Capacity
 - Based on territory size



Habitat Suitability Models

- How do changes in conditions influence habitat suitability?
 - Restoration Effectiveness

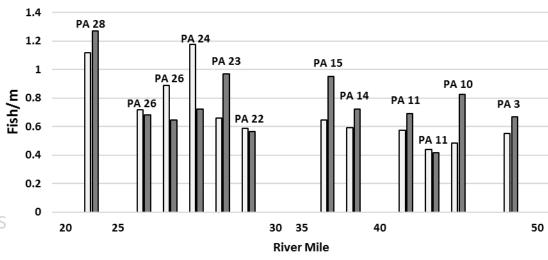
Site Summary Metrics:

Weighted Usable Area (WUA)

$$WUA = \sum_{i=1}^{n} Suitability_i * Area_i$$

- Normalized WUA
 - WUA/Area
 - Standardized, easier to compare among sites/basins
- Carrying Capacity
 - Based on territory size

Juvenile Chinook Carrying Capacity





Habitat Suitability Models

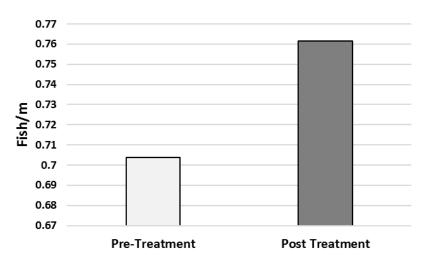
- How do changes in conditions influence habitat suitability?
 - Restoration Effectiveness

Site Summary Metrics:

Weighted Usable Area (WUA)

$$WUA = \sum_{i=1}^{n} Suitability_i * Area_i$$

- Normalized WUA
 - WUA/Area
 - Standardized, easier to compare among sites/basins
- Carrying Capacity
 - Based on territory size



Avg. Juvenile Chinook Carrying Capacity at Treatment Sites

8.2% increase in capacity at treatment sites

Conclusions & Adaptive Management

Overall Pools **Restoration Plan Goals** LWD Habitat 1 key LWD piece per channel width Increase pool frequency by 15% **BiOp Goal** 17% improvement in overall habitat conditions **Preliminary Conclusions** Trajectory is toward Restoration Plan Goals Restoration × ↗ Need to see additional habitat improvements Conclusions & to meet BiOp goals Adaptive **Objectives/Goals** Monitoring needs to be long term to be conclusive What are we missing? Identify Metrics **Evaluate Results** Methods Adaptive Management K V Use results to prioritize new projects What projects could use additional Establish Study Collect Data Design ← supplements to original design and why?

Lessons Learned

- Restoration/Recovery Goals can be vague
 - Work with managers to clearly define goals and how to measure them
 - What does 17% improvement in overall habitat conditions mean?
- Work with restoration implementers to clearly define project objectives
 - Develop hypotheses (project level or even structure level)
 - What does habitat complexity mean and how do you measure it?
 - Provide constructive feedback on restoration outcomes
 - Were objectives met?
- Coordination among stakeholders is key
- Develop an Adaptive Management Plan for guidance
 - Restoration Design
 - Monitoring Objectives